Appendix A - Crime Visualisations

A.1 February 2014

A.1.1 Anti-Social Behaviour

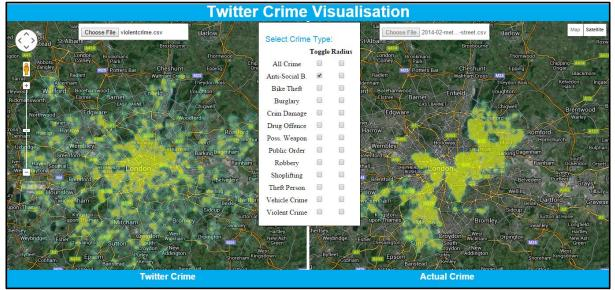


Figure 1: Anti-Social Behaviour February 2014

Twitter	Crime	Vis	sua	lisation
ed Choose File violentcrime.csv Harlow. Broabourne Broabourne		Select Crime Type: Toggle Radius		Str Choose File 2014-02-metStreet csv Harlow Map Satellite StrAlbalts Brobburne Roxw
Igdon Abbots Colney Brockmans Thornwood Chira	All Crime	r oggre i	Madius	Colney Brookmans Thornwood Chipping-Add
Langley M25 Potters Bar Cheshunt Epping On Radlett Waltham Cross M25	Anti-Social B.			Radlett M25 Potters Bar Cheshunt Epping Ongar Blackmore Blackmore
Sarratt Aldenham Theydon Bois H	Bike Theft			Idenham Theydon Bois Kelvedon Ingate
vleywool Watford Borchamwood Enfield Loughton			-	ord Borehamiwood Enfield Loughton
EAST BARNET Chigwell	Burglary Crim Damage			Edgware Edgware Brentwood B
Northwood Pinner	Drug Offence			ner - Woodford Warley
Romford	Poss. Weapon			Harrow Romford Auto
Uxbridge Wembley Holloway Holloway Holloway				Wembley Holloway Stratford Hornchurch Lar Bulphan
Greenford	Public Order			Barking Dagennam
Wer Haves Southall SHEPHERD'S London	Robbery			thall - SHEPHERD'S / London Orsett
Brentford Belvedere Purt	Shoplifting			Brentford Belvedere Purleet Grays
ny Ann Hounslow Ann	Theft Person			nslow Welling Addit Tilbury
upon: Thames Twickenham Besley Dartforn Sidcup	Vehicle Crime			wickenham Bexley Dartford Gravese
Kingston upon Thames Mitcham Bromley Sutton at	Violent Crime	U		upon Thames Mitcham Bromley Sutton at Hone
Shertsey West Swanley		hertsey	X	West Swanley Longheid
Lessington Sutton South M25	New Ash Green	Wey	bridge	Chessington Sutton South New M25 Green
Addinaton	Vest jsdown	Byfl	100 C 100 C	Ensom Purley Addington West
Twitter Crime				Actual Crime

A.1.2 Bicycle Theft

Figure 2: Bicycle Theft February 2014

A.1.3 Burglary

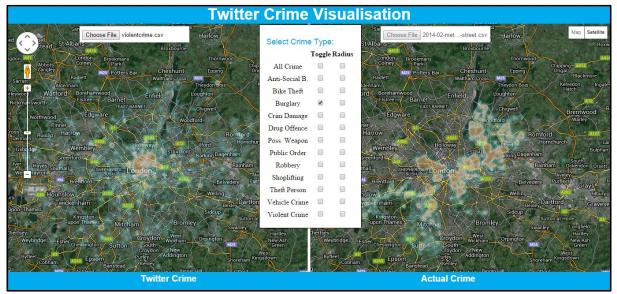


Figure 3: Burglary February 2014

A.1.4 Criminal Damage

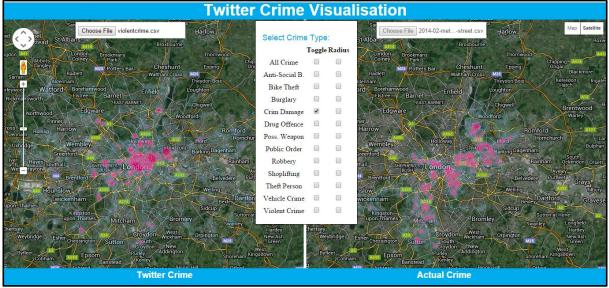


Figure 4: Criminal Damage February 2014

A.1.5 Drug Offences

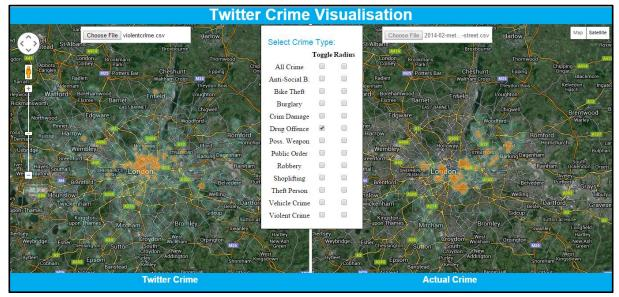


Figure 5: Drug Offences February 2014

San Choose File violentcrime.csv St Albans Brothourne	Harlow	Select Crime	Туре	:
London Brookmans	Thornwood	Toggle Radius		
Colney Park M25 Potters Bar Cheshunt	Epping	All Crime		
Radlett Waltham Cross	M25	Anti-Social B.		
Borehamwood	Theydon Bois F Loughton	Bike Theft		
ee Barnet EAST BARNET	Chigwell	Burglary		
Edgware		Crim Damage		
		Drug Offence		
Holoway -	liford	Poss. Weapon	•	
bley STR. 11-ORD	BarkingDagenham	Public Order		
	Rainham	Robbery		
RUSH AND	Belvedere Purf	Shoplifting		
		Theft Person		
	Bexley Dantford	Vehicle Crime		
ngston h Thames - Mito Com	Sutton at	Violent Crime		
Mitcham	Swanley	Handard	ertsey	
Croydon West wickham		Hartley New Ash Green		bridge
Croydon New Purley Addington	Wes		Byf	
ad Kenley Biggi	Shoreham Kingsut			Cobhar
Twitter Crim	e			

A.1.6 Possession of Weapons

Figure 6: Possession of Weapons February 2014

A.1.7 Public Order

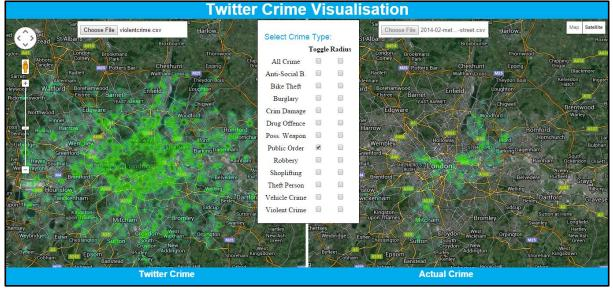


Figure 7: Public Order February 2014

Twitter Crime Visualisation Map Satell Harlow Choose File violentcrime.csv se File 2014-02-met...-street.cs Select Crime Type: Toggle Radius All Crime Anti-Social B. Bike Theft Burglary Crim Damage Drug Offence Poss. Weapon Public Order Robbery 1 Shoplifting Theft Person Vehicle Crime Violent Crime A243 Eps Twitter Crime **Actual Crime**

A.1.8 Robbery

Figure 8: Robbery February 2014

A.1.9 Shoplifting

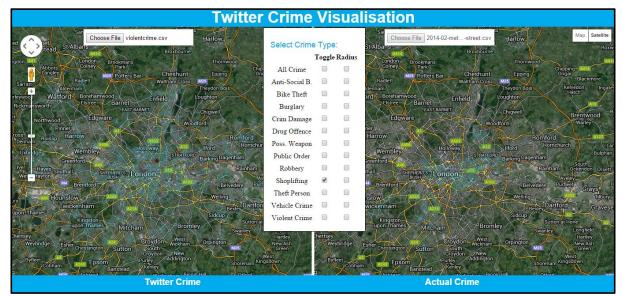
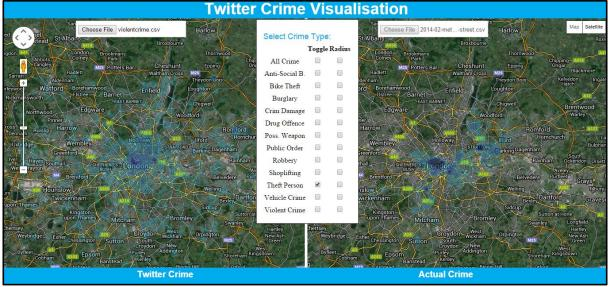


Figure 9: Shoplifting February 2014



A.1.10 Theft from the Person

Figure 10: Theft from the Person February 2014

A.1.11 Vehicle Crime

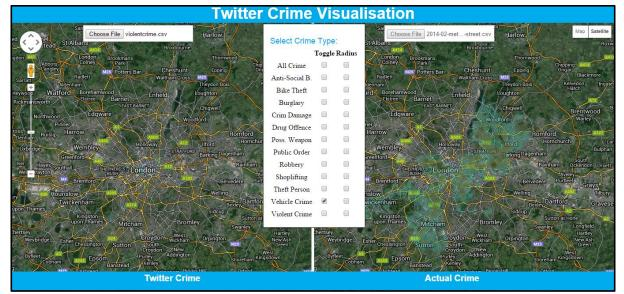
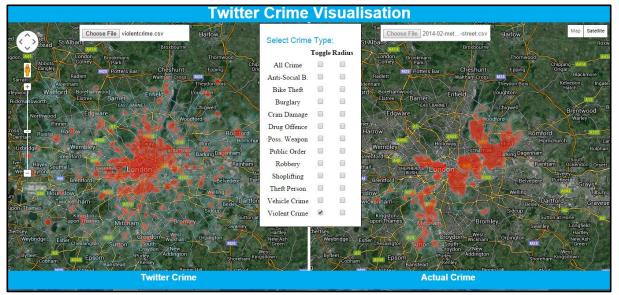


Figure 11: Vehicle Crime February 2014



A.1.3 Violent Crime

Figure 12: Violent Crime February 2014

A.1.13 All Crime

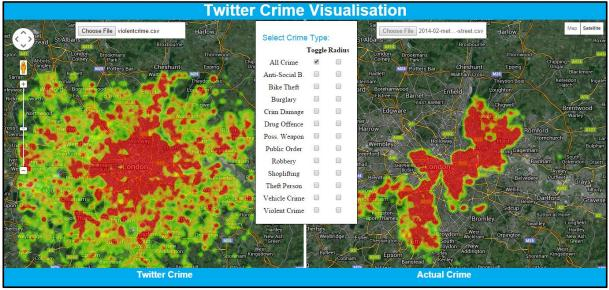


Figure 13: All Crime February 2014

A.2 March 2014

A.2.1 Anti-Social Behaviour

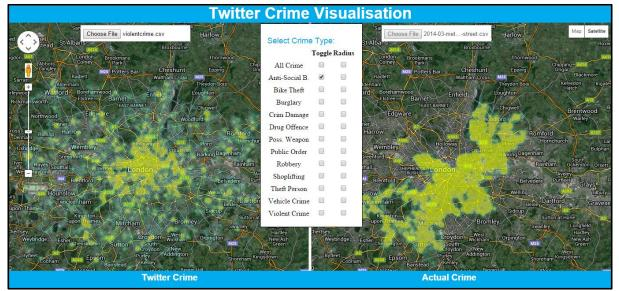


Figure 14: Anti-Social Behaviour March 2014

A.2.2 Bicycle Theft

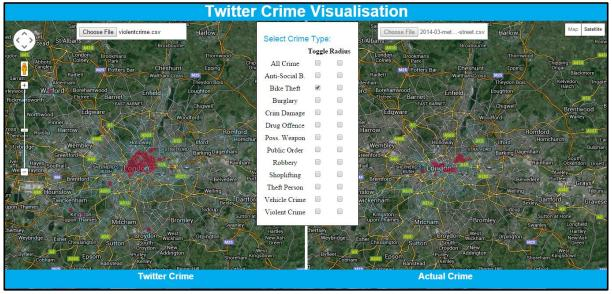


Figure 15: Bicycle Theft March 2014

A.2.3 Burglary

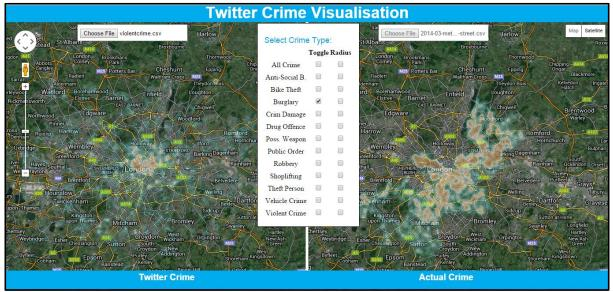


Figure 16: Burglary March 201

A.2.4 Criminal Damage

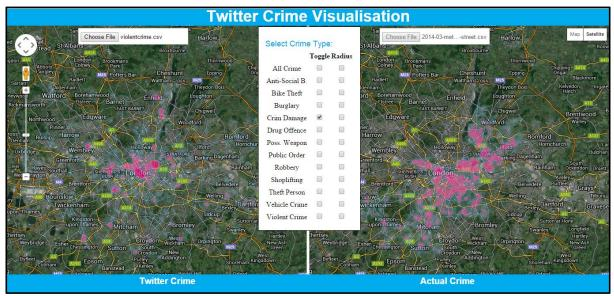


Figure 17: Criminal Damage March 2014

A.2.5 Drug Offences

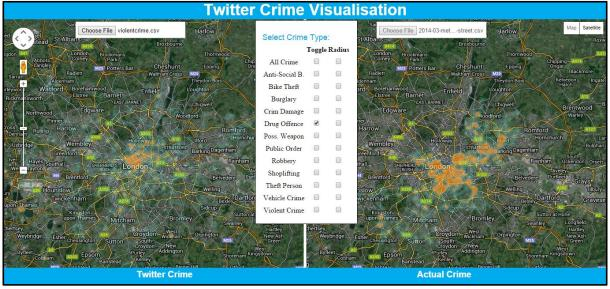


Figure 18: Drug Offences March 2014

A.2.6 Possession of Weapons

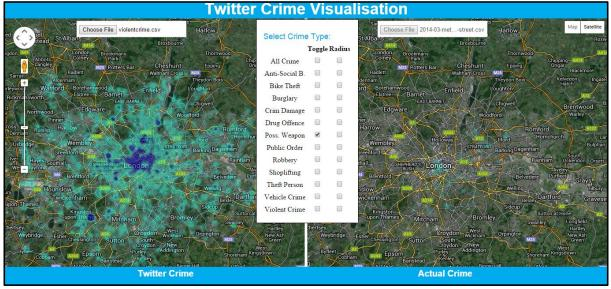


Figure 19: Possession of Weapons March 2014

A.2.7 Public Order

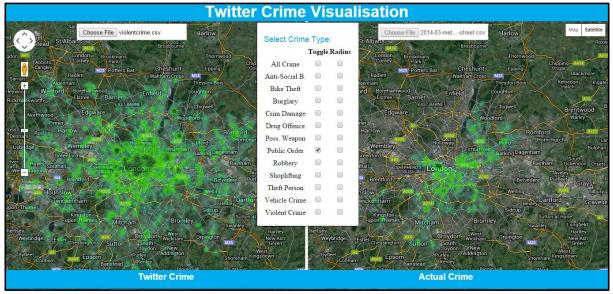


Figure 20: Public Order March 2014

A.2.8 Robbery

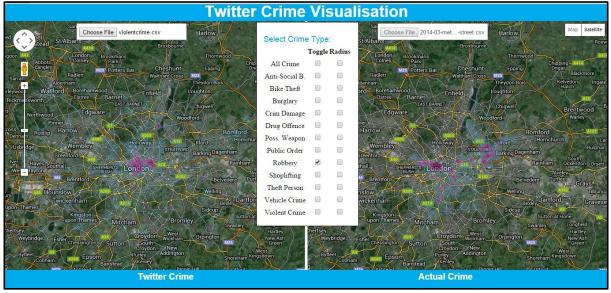


Figure 21: Robbery March 2014

A.2.9 Shoplifting

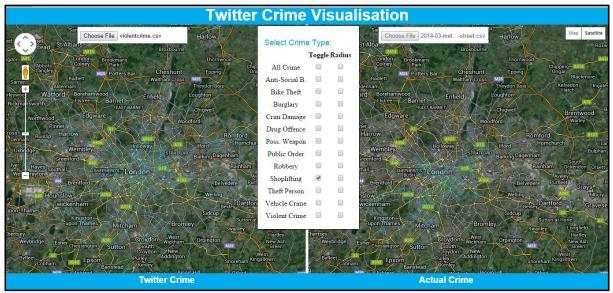


Figure 22: Shoplifting March 2014

A.2.10 Theft from the Person

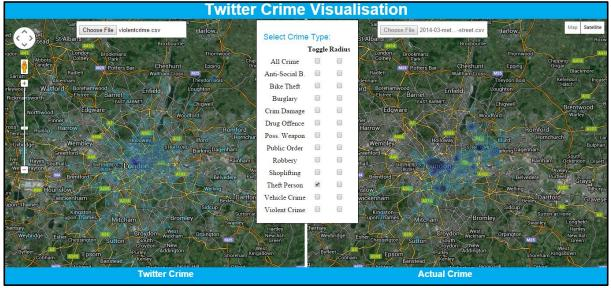


Figure 23: Theft from the Person March 2014

A.2.11 Vehicle Crime

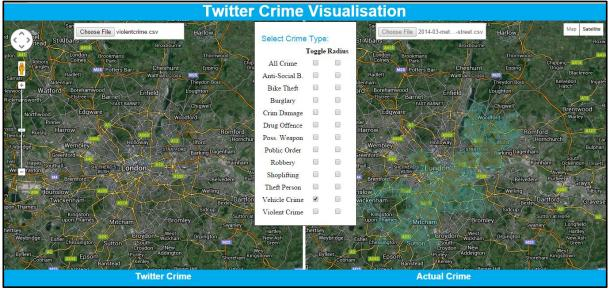


Figure 24: Vehicle Crime March 2014

A.2.12 Violent Crime

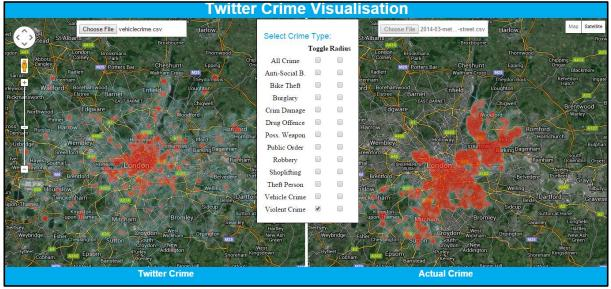


Figure 25: Violent Crime March 2014

A.2.13 All Crime

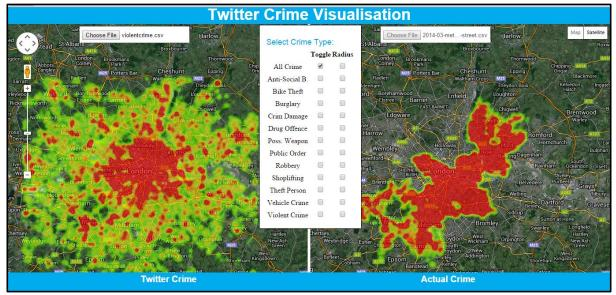


Figure 26: All Crime March 2014

A.3 April 2014

A.3.1 Anti-Social Behaviour

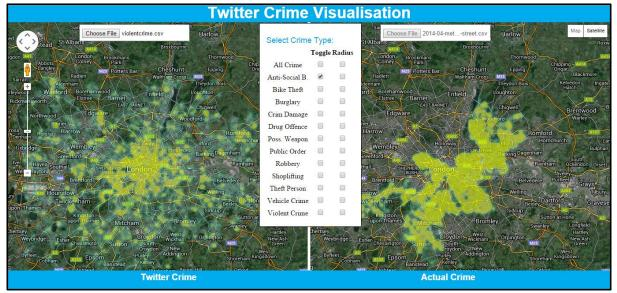


Figure 27: Anti-Social Behaviour April 2014

A.3.2 Bicycle Theft

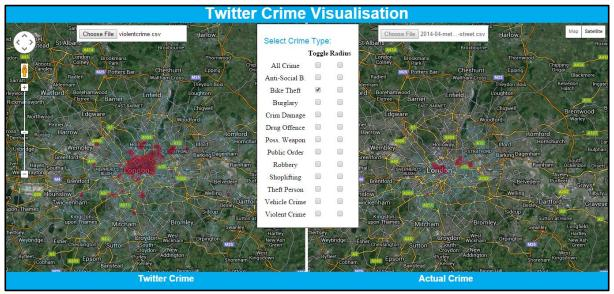


Figure 28: Bicycle Theft April 2014

A.3.3 Burglary

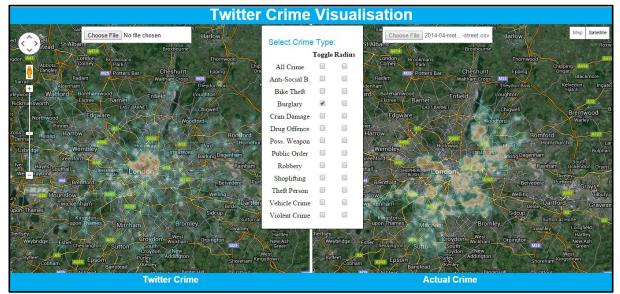


Figure 29: Burglary April 2014

A.3.4 Criminal Damage

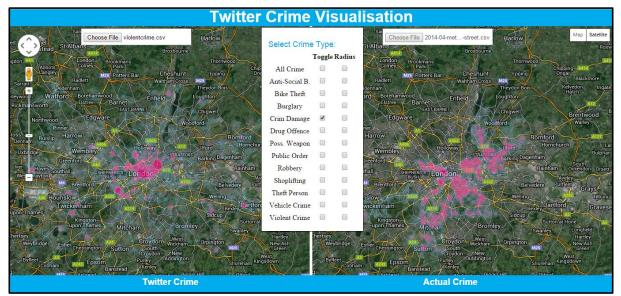


Figure 30: Criminal Damage April 2014

A.3.5 Drug Offences

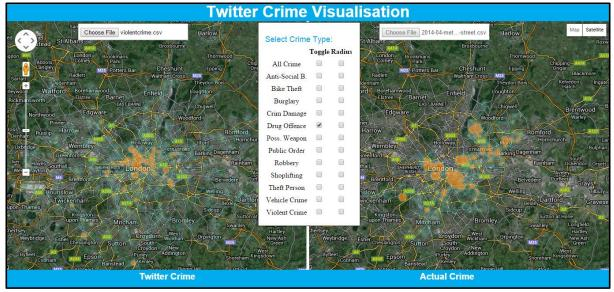
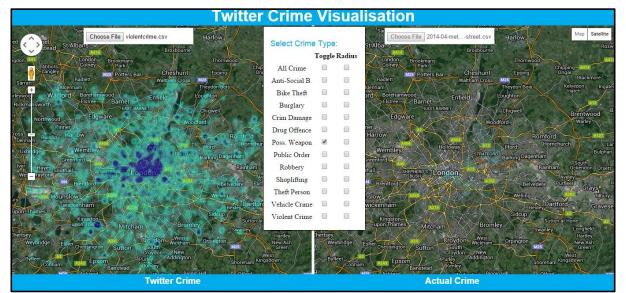


Figure 31: Drug Offences April 2014



A.3.6 Possession of Weapons

Figure 32: Possession of Weapons April 2014

A.3.7 Public Order

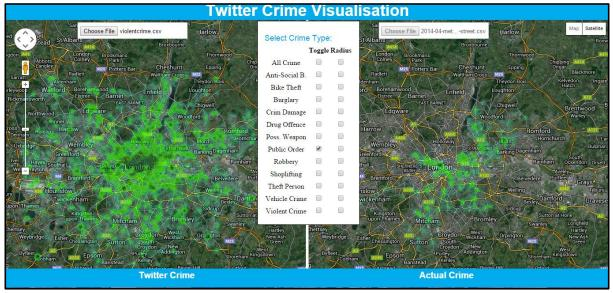


Figure 33: Public Order April 2014

A.3.8 Robbery

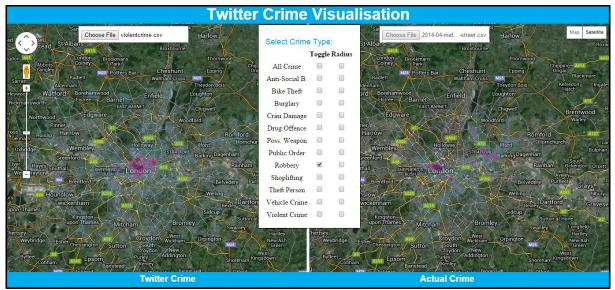


Figure 34: Robbery April 2014

A.3.9 Shoplifting

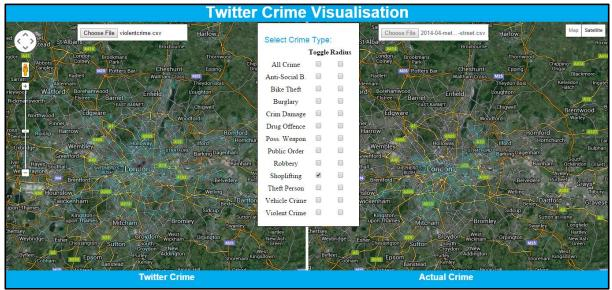


Figure 35: Shoplifting April 2014

A.3.10 Theft from the Person

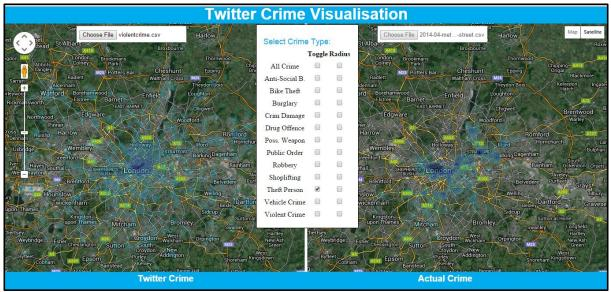


Figure 36: Theft from the Person April 2014

A.3.11 Vehicle Crime

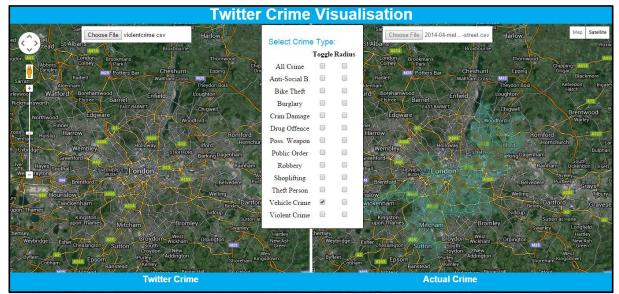


Figure 37: Vehicle Crime April 2014

A.3.12 Violent Crime

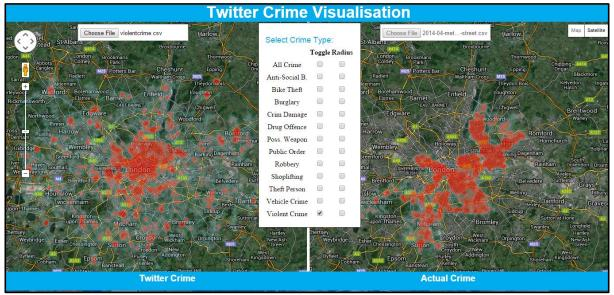


Figure 38: Violent Crime April 2014

A.3.13 All Crime

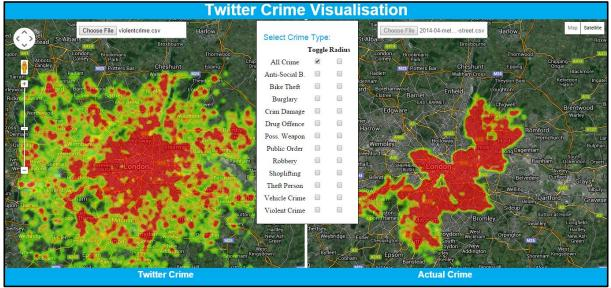


Figure 39: All Crime April 2014